

4th International Conference-Workshop on Sustainable Architecture and Urban Design ICWSAUD2019

SPATIAL ANALYSIS ON MALAY BUILDINGS FOR CATEGORIZATION OF MALAY HISTORIC BIM LIBRARY

Muhammad Hadi Mustafa^{a*}, Maisarah Ali^b, Kamsiah Mohd Ismail^b Khairusy Syakirin Has Yun Hashim^a Mohamad Saifulnizam Suhaimi^a

ARTICLEINFO

Article history: Received 23 November 2018 Received in revised form 20 December 2018 Accepted 26 January 2019 Available online 26 July 2019

Keywords:
Historic Building
Information Modelling,
Malay architecture,
cultural heritage,
BIM library categorization,
spatial analysis,
Malay Historic BIM

A B S T RA C T (Maximum 200 words)

Problem statement/Literature Review: In Malaysia, Malay cultural architecture is becoming a popular topic since Malay architecture is believed to have unique characteristics, which would be beneficial if translated into BIM environment. However, a BIM library needs a localized system and categorization for its interface since a cultural heritage library should reflect their own original identity of architecture. From literature, it was found that the traditional design form in Malay architecture can be identified through several aspects that are inherent physical elements in the design which can be sorted into five distinct categories which are (i) Structural members (ii) Non-structural members (iii) Aesthetic and decorative elements (iv) Spatial composition and organization and (v) Material and construction technology. Methodology: In order to develop a BIM library with cultural identity, this paper further the study on the characters of Malay architecture based on the spatial composition and organization aspect with respect to the theory of space and taxonomy. Results & Analysis: A spatial analysis on the layout of multiple historic Malay buildings consisting of commoners' house and palaces were conducted where the naming of areas within the building zones was identified and presented to propose a novel categorization structure for Malay Historic BIM library. Conclusion: This study proposed an approach on how to address the issue of developing a BIM library based on the cultural architecture characters.

*Corresponding author (Muhammad Hadi Mustafa). Tel/Fax: +603-6196 4000 Ext.4564. E-mail addresses: hadimustafaphd@gmail.com.

^a Department of Quantity Surveying, Kuliyyah of Architecture and Environmental Design, International Islamic University (IIUM), MALAYSIA

^b Department of Civil Engineering Kuliyyah of Engineering, IIUM. MALAYSIA

1 Introduction

Investment in technology has always been to improve effectiveness and increase performance in the design and build process to yield a higher return of investment at the end of the day (Mohd-Nor and Grant, 2014). Due to the benefits of Building Information Modelling (BIM) and its huge potential of improving the Architecture, Engineering and Construction (AEC) industry, governments around the world have started to mandate the use of BIM in their own country as part of their initiatives to achieve Sustainable Development Goals (SDG) and embracing the Industrial Revolution 4. BIM is a process for creating and managing information on a construction project across the project lifecycle (National Building Specification, 2016). Among the main objectives of BIM is to support decision-making process in a project, offers improved quality assurance and data exchange in the process. It is also meant to increase the effectiveness and efficiency of any design work because designing tasks are time-consuming. Using BIM, architects are able to virtually construct the building before physical construction begins on site. To increase design efficiency, among the approach that BIM offers to speed up the design task is with the creation of BIM library. By having a BIM database or library, it eliminates the redundancy of creating similar elements, thus reducing unnecessary workload for designers. BIM models are capable of embedding key building information into the model including materials with their physical properties.

BIM libraries are performing as online sources for building product models. It is important to have proper organisation and categorization within the database in order to effectively use it. With BIM has managed to establish itself in the designing, planning and execution stages of projects, many BIM practitioners and BIM providers embark on sharing their work on various platforms. Among platforms that are popular for these practitioners to share are RevitCity, BIMObjects, NBS National BIM Library, MYBIM library, Arcat, Smart BIM library and BIMsmith. The contents are mostly generic BIM model which focuses on simple and contemporary design. Most designs are found to be contemporary because BIM approach is originally intended for the design process of new projects. However, according to Afsari and Eastman (2014), there are no standard or guideline in organizing the objects systematically within the database. Apart from that, none of the libraries has a specific-theme library based on cultural architecture or designs from over the world.

While cultural architecture carries its own diversely unique identity and characters, it is always essential to appreciate diversity. Therefore, it is imperative in order to create a BIM library based on cultural architecture, and BIM practitioners should establish the library based on the culture's character and identity instead of having a generic BIM library categorization.

Among unique cultural architecture available worldwide is the Malay architecture. According to Merriam-Webster dictionary, Malay is a member of a people of the Malay Peninsula, eastern Sumatra, parts of Borneo, and some adjacent islands. The characters of Malay architecture is unique because its characters are believed to be inherited from their legacy of an irreplaceable source of Malay lifestyle, history, and inspiration (Sim, 2010). The authors such as Said (2007) and Sim (2010) complemented that the Malay has invented one of the most sophisticated and amazing houses, kenned as traditional Malay houses. There are also researches mentioning that the Malay have high skills in woodcarving and their beautiful artworks are represented in their houses and buildings (Ismail, Haron, Ramli and Manan, 2015).

This paper objective is to analyze the spatial arrangement from historical Malay buildings in order to propose the categorization in Malay historic Building Information Modelling (MHBIM) library. In identifying and studying the main characters of the Malay architecture, this study reviews and analyses on spatial arrangement because space can be considered as the basic language in architecture. Finally, the findings will act as the basis in organizing the database, to facilitate the use of the library. The main aim of this study is to address the issue of developing a BIM library based on the Malay cultural architectural characters.

2 Theory of Space in Architecture

Space is an important aspect of architecture. Space creates a special relationship between function and social meanings in building (Hillier and Hanson, 1984). According to them, the order of space in buildings is really about the order of relations between people.

"Architecture is not a 'social art' simply because buildings are important visual symbols of society, but also because, through the ways in which buildings, individually and collectively, create and order space, we are able to recognise society: that it exists and has a certain form." (Quoted from The Social Logic of Space, Page 2.)

The theory of space in architecture proposed by Rudolph Micheal Schindler in the eighteenth century mentioned that architecture is an art that had evolved to a more sublime and abstract level by relinquishing its symbolic capacity to speak (Park, 2015). He argues that the notion of space in architecture dealt with mental processes as space was being conceived. Therefore, the form creation in architecture referred not only to the act of physical fabrication but also to the entire mental process that led from inception to completion. The theory also argues that 'human beings could not conceive space' but instead always conceived rooms. However, Yuan (1987) claims that Malay architecture is unique because most of the Malay accommodation is divided into areas, rather than rooms, for various social and household activities. Abidin (1981 as cited in Hoseini et al., 2014) divided the areas into four zones, *the Front Zone, Main (Middle) House Zone, Kitchen Zone and Rear Zone*.

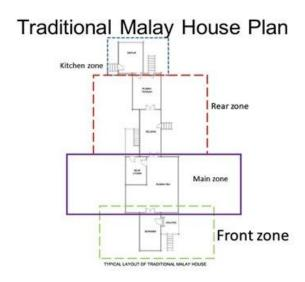


Figure 1: Typical Traditional Malay house layout (Hoseini, 2014)

2.1 Malay Architecture

In Malaysia, it is difficult to define Malay architecture due to the term "Malay" itself, which is not clear (Moqbel, 2014). According to the Malaysian constitution, Malay is defined as "a person who professes the Muslim religion, speaks the Malay language, and conforms to Malay customs". In the meantime, the definition of Malay cannot be limited to Malaysian only if the physical attributes of humankind are considered. Malay architecture, is a subset of South East Asian architecture, and being rooted in the Malay archipelago, its geographical reality of widely dispersed lands has made the Malay cultural region, a wide, regionally and cultural diverse

entity and this diversity is also rich in terms of both physical expression and verbal expressions of its local architecture. The similarities in colour of the skins, historical background such as their previous common kingdom, civilization, religions, beliefs and DNA of the people living in the Malay Archipelago might play an important factor as observed by Alfred Wallace (cited in Van Whye, 2015):

"Two very strongly contrasted races inhabit the Archipelago—the Malays, occupying almost exclusively the larger western half of it, and the Papuans, whose headquarters are New Guinea and several of the adjacent islands."

The architecture that reflects regional influence is known as 'vernacular'. The term 'vernacular' is derived from the Latin 'vernaculus', meaning native, and is most widely used to denote indigenous, tribal, folk, peasant and traditional architecture. According to Chen (1998), vernacular house forms evolved according to different cultural settings and are the results of long-term modification, adaptations, shared experiences and innovations. The terms 'vernacular', 'traditional', 'indigenous', and 'regional' are often used interchangeably (Sim, 2010). Due to the richness of cultures of the Malay within the Malay Archipelago, it is difficult to define Malay architecture unless a well-justified scope can be established. Anis et al. (2017) attempted to define the scope based on cultural influence with historical Malay palaces in Malaysia and found that there are eight influences affecting Malay architecture that can be grouped together. The influences identified are labelled as 'Region 1 –Langkasuka Heritage, Region 2-North Straits of Malacca, Region 3- 'The Perak, Selangor, Deli, Siak, Kampar and Langkat" region, Region 4-Minangkabau Diaspora, Region 5- Riau Palembang diaspora, Region 6- 'The Johor, Riau and Lingga', Region 7- East Malaysia and West Borneo, and Region 8- "Makassar, Palembang, Maluku, Bulungan and Buton' grouping (Anis et al., 2017). Mohidiin et al. (2012) argue that the architecture of administrative buildings in Malaysia can be grouped into six (6) influences or styles namely '1. Traditional vernacular style 2. Dutch colonial style 3.Neo baroque style 4.Anglo-India style 5. Modern expressionism style 6. Postmodern revivalism style'. This search for identity shows that there are various traditional and hybrid Malay house forms can be identified within the region (Yuan, 1987).

2.1.1 Characteristics of Malay architecture and their Categorization of components

The authors such as Said (2007) and Sim (2010) complemented that the Malay has invented one of the most sophisticated and amazing houses, kenned as traditional Malay houses. The house is believed to be inherited from their legacy of an irreplaceable source of Malay lifestyle, history, and inspiration. Undeniably, the architectural design of a traditional Malay house is unique on its own. Its uniqueness in the design has reflected the identity of the owner, socioeconomic, culture and history of the past. However, the design may look similar in nature (kindred), but the styles of Malay houses differ from state to state in Malaysia. In other word, the houses are identically in function but diverse in design. The houses generally accommodated Malaysia's tropical climate, with flexibility in the design and utilization of space.

According to Md. Nor and Isa (2015), the traditional design form in Malay architecture can be identified through several aspects that are inherent physical elements in the design. These elements can be sorted into five distinct categories.

- 1. Structural members.
- 2. Non-structural members
- 3. Aesthetic and decorative elements.
- 4. Spatial composition and organization
- 5. Material and construction technology

2.1.2 Structural, non-structural, aesthetic and decorative elements, material and construction technology.

Structural members of a building are the components such as beam and columns which primarily carry the load of the building. Non-structural components include doors, windows, railing, decorations and roof. According to Yaaman & Azrin (2013), Roszalan (2014) and Raktim (2016), a typical traditional Malay house consists of plinth, column and beam as their structural members; roof, wall, floor and openings such as door and windows as non-structural members, and decorations of motifs as their aesthetic elements. The traditional Malay houses are a functional product of human-made architecture (Yuan, 1987), for a total consideration of design values, which is embedded many conceptions, notion, and ideology in one unit which the experience of the entire house is achieved through the sensory factors. The materials used

are normally from high strength grade timber such as Cengal for the structural members while a softer grade timber such as Meranti, Jati or Merbau are used for the non-structural and decorative components. Among the characters of Malay house is because of the 'tanggam' or mortice and tenon technique used, where the house was constructed without using nails. The technology used is environmental-friendly and considered as unique workmanship in the construction field.

2.1.3 Spatial composition and organization

Among other characters of Malay buildings' architecture is the spatial composition and organization. The architecture from the Malay race is unique because most of the Malay dwellings is divided into areas, rather than rooms, for various social and household activities (Moqbel, 2014). The typical plan layout of a Malay house is normally discussed according to zones, the inhabitants' interactions through daily activities (functional components), domains that are gender-related, age-related and guest-related. Abidin (1981 cited in Ghaffarian Hoseini et al., 2014) divided the zones into four, the Front Zone, Main (Middle) House Zone, Kitchen Zone and Rear Zone. Many other works of literature, on the other hand, zoned the interior spaces into public and private spaces or in accordance with functional elements. In Malay history, the palaces and aristocratic houses are exaggerated or scaled up according to certain proportion from houses due to its main construction arising from timber (Wong, 2011; Anis et al., 2017). Therefore, it is believed that there must be standard conventions that link smaller scale typologies such as houses with complex typologies such as palaces. Anis et al. (2017) stated the 'rumah ibu' could be referred to the main lobby of a palace. The main lobby is assumed to have a 'tiang seri' which normally is positioned in the centre of 'rumah ibu'. Rumah *ibu*, as the core space of the house, which may refer to two things: the volume of the main house and the space inside to serve as living room in the daytime and bedroom at night. Chen, Ariffin and Wang (2008) suggested that the main area of Malay building is quite distinctive for having the largest volume and the highest roof. They claimed that there are three main spaces that form a quite rigid layout relationship in Malay house which are the Serambi, rumah ibu and kitchen. Serambi functions as the reception area, dining room or bedroom for the guests, and the floor can be sat or slept on. Kitchen basically is the space for cooking and eating (Chen, 1998). This similarity of components application within the spatial organizations give Malay architecture a

sense of their own cultural character. In addition, Lim (1987) also observed that the main building of a Malay house can be considered the prototype for all of its associated buildings, and can be considered as the pivot from which various ways of expansion are developed into different house types in different areas in terms of spatial organization and construction method. He claimed that there would be more diversified spatial and formal transformations through the input of some foreign construction language such as *verandah* or balcony, which refers to the front area of the building, similar to *serambi*.

2.2 BIM library

A BIM library is a database consisting of BIM objects where the contents can be downloaded, edited and utilized for the benefits of design utilization. BIM libraries simplify the process of finding appropriate objects for a design (NBS, 2018). The objective of creating a BIM library is to capture information that will be beneficial to solve the customers' issues, pains, and goals. Ultimately, the library becomes the foundation for building decision-making tools that are capable of measuring cost reductions, cost avoidances and values added. Building a high-quality value inventory or database takes time and effort, but the payback comes tenfold. The main aim of having a database is to improve the sharing of information between different professionals within a project, to solve the interferences between them, avoiding the creation of mistakes, decreasing costs, obtaining good results Among the main benefits of having a BIM library are:

1- It enhanced collaboration and transparency

Using BIM library, it helps to enhance the collaboration between project stakeholders where the information is embedded inside the BIM objects. It has standardized information which referred as a one-stop centre for information resource. By having standardized information embedded which can be easily accessed, it increases working transparency and reduces the risk of ambiguity in executing construction project. With BIM, all parties are encouraged to work collaboratively and share information with each other, where the library provides act as a better platform to share information efficiently.

2- Knowledge is easily transferred

With all stakeholders referring to and using the same model, significant time is saved, and the transfer of knowledge within teams and between different parties is streamlined. Automation and customisation features can also help in reducing the time spent communicating and adding new information. Through the library, it provides a reliable and sustainable way to transfer information about data such as measurements, materials, description and maintenance instructions.

3- The BIM model is available from anywhere, at any time

Most of the BIM library are cloud-based web services, which means the objects and data are accessible with the connection of the internet.

4- BIM library as decision support system for cultural heritage management

By having BIM library, it enables a more efficient way of working, with a consequent time and cost saving (Giudice and Osello,2013). The availability of BIM objects which suitable for industrial elements and modern architecture can be usefully applied to heritage documentation and management of the data on conservation practices. The availability of BIM library can help in supporting preventive conservation, information sharing and knowledge dissemination of heritage, for professionals, public institutions and experts involved in any decision making process.

3 Methodology

In studying the architecture of the Malay, there are many buildings typologies such as the palaces, aristocrats' house, commoners' house, mosques and administration buildings. For this paper, researchers will study on the commoners' house and Malay palaces only because it is believed that palaces are the exaggeration of scales from commoners houses (Wong, 2011 and Tengku Anis et al. 2017). Multiple case studies technique is applied where six (6) Malay palaces and two (2) commoners house in Peninsular Malaysia are selected, and their building layouts are retrieved. The buildings are Istana Balai Besar Alor Setar (Kedah), Istana Balai Besar Kota Bharu (Kelantan), Istana Seri Menanti (Negeri Sembilan), Istana Tengku Long (Terengganu), Istana Gahara (Perak), Istana Leban Tunggal (Pahang), Rumah Pak Ali (Selangor) and Rumah

Haji Akil (Johor). This study uses historical research strategies as its methodology due to its focus on 'a setting or circumstances from the past' in attempts to provide the meaning of human actions conducted from encounters with the subject of investigation or derived from 'textual-archival or artefactual sources' and fieldwork (Groat & Wang, 2013). Historical research depends on a constructed logic of interpretation, but that interpretation is based on documents and artefactual evidence, and typically entails a narrative structure. Therefore, data are collected through literature review and variety sources of Malay buildings documentation such as measured drawing reports and CAD documentation to explore the enquiry of this paper.

4 Analysis

4.1 Taxonomical categorization of areas in Malay buildings

Based on the buildings' layout, researchers study their spatial arrangement by identifying the zoning within the layout and extracted the naming of areas given in the layouts. Buildings' layout was collected from International Islamic University Malaysia's Kuliyyah of Architecture and Environmental Design Heritage Laboratory and Universiti Teknologi Mara (UTM) Center for the Study of Built Environment in the Malay World (KALAM). The marking for boundaries of the zoning starts from the front entrance and the ending boundaries for the zoning is considered when there is a change of function within areas (Gullberg, 2016). For example, the front zone ends when the area of *rumah ibu* starts. The analysis is shown in Figure 2,3 and 4, whereas the outputs are tabulated in Table 1 and 2.

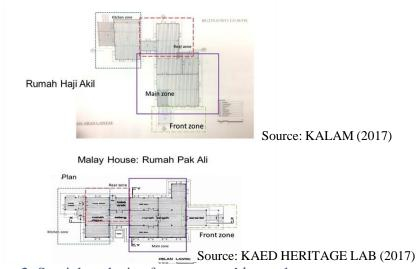
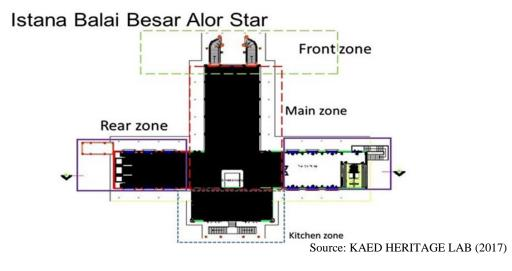


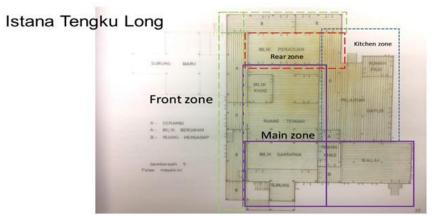
Figure 2: Spatial analysis of commoners' house layout



Istana Balai Besar Front zone Main zone Rear zone Rear zone Front zone Source: KALAM (2017) PELAN LANTA ZONE Front zone Source: KALAM (2017) PELAN LANTA ZONE

Figure 3: Spatial analysis of Malay palaces' layout

Front zone Source: KAED HERITAGE LAB (2017)



Source: KALAM (2017)

Istana Leban Tunggal

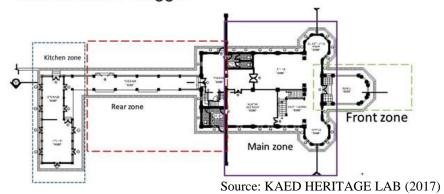


Figure 4: Spatial analysis of Malay palaces' layout

4.1.1 Traditional Malay house

Table 1: Areas found in commoner's house layout

No	Rumah Pak Ali Source:	Rumah Haji Akil Source: KALAM
		Source, KALAWI
1	Rumah Tengah	Serambi
2	Ruang Makan	Pelantar
3	Rumah dapur	Rumah dapur
4	Selang	Rumah Ibu
5	Rumah Masuk	Rumah Depan
6	Bilik tidur	Bilik
7	Bilik Setor	Para-para (anjung)
8	Serambi	Jambatan (Selang)

Source: Authors' work

4.1.2 Malay Royal Palaces

Table 2: Areas found in Malay palaces layout

No	Istana Tengku Long	Istana Balai Besar Kota	Istana Seri Menanti	
	Source: KALAM	Bharu		
1	Surung	Surung hadapan	Serambi Pangkal	
2	Balai	Surung tengah	Serambi Hujung	
3	Dapur	Surung	Serambi Tengah	
4	Rumah padi (storage)	Balai Bujur	Ruang santapan	
5	Pelantar	Pejabat	Ruang menanti	
6	Serambi	Rumah ibu kelong	Kelek anak	
7	Ruang Mengadap	Balai pacaparsida	Bilik Peraduan	
8	Bilik santapan	Balai perasapan	Lompang	
9	Ruang tengah	Dapur	Langkan	
10	Ruang khas	Bilik Mesyuarat	Ruang Keluarga diraja	
11	Bilik peraduan	Setor		
12	Bilik Bersiram			
No	Istana Balai Besar	Istana Leban Tunggal	Istana Gahara	
	Alor Setar			
1	Grand Staircase (Porch)	Porch	Verandah (serambi)	
2	Dewan Balai Lepau	Guest living room	Office	
3	Serambi Kanan	Office	Living area	
4	Serambi kiri	Dining area	Entrance hall	
5	Singgahsana	Master bedroom	Dining area	
6	D:111 G: 1		Bedroom	
U	Bilik Siak	Toilet	Bedroom	
7	North Wing	Toilet Passage (selang)	Bedroom bathroom	
7	North Wing	Passage (selang)	bathroom	
7	North Wing	Passage (selang) Storage	bathroom Kitchen	

Source: Authors' work

^{*}Corresponding author (Muhammad Hadi Mustafa). Tel/Fax: +603-6196 4000 Ext.4564. E-mail addresses: hadimustafaphd@gmail.com.

5 Result and Discussion

The output confirms that the layouts of Malay historic buildings can be categorized into the Front Zone, Main (Middle) House Zone, Kitchen Zone and Rear Zone as according to zonings proposed by Abidin (1981). This also confirms the claim by Wong (2011) and Tengku Anis et al. (2017) that the palaces and aristocratic houses in Malay history are an exaggeration from houses. It can be deduced that the conceptually, the space between the typical house, palaces and aristocrat house have a similar 'social logic of space". It is observed that the number of areas within the zone increases as the typology of the buildings changes from houses to palaces. The increase in number of areas is due to the needs for space's function. A normal house not necessarily has to accommodate visitors as often as , and the royalty might have to. According to Sim (2010), areas in Malay house normally started with 'rumah ibu' and will be expanded to other areas to accommodate the owner's roles in society.

One of the famous mantras in architecture is "form follows function" as famously said by Louis Sullivan (Guimera and Pardo, 2018), which Sullivan credited the rule was actually originated from the ancient Roman architecture. From the analysis, it can be deduced that Malay architecture also adhered to the rule. As space plays an important role in society, the Malay community is observed to be adaptive in nature since they practice the concept of incremental housing. Incremental housing is an addition system of a building which grows with the needs and means of the owner (Yuan, 1987). The system being practice requires only a small initial capital investment and grows when the owner has the reason to expand their building. Normally, the incremental housing concept for traditional Malay house starts with *rumah ibu* and will be followed by other areas. This also can be deduced that among unique characters of Malay buildings is that they are flexible to changes. This is mostly possible since the materials are mainly made from timber. Figure 5 shows the common addition sequence as previously suggested by Yuan (1987).

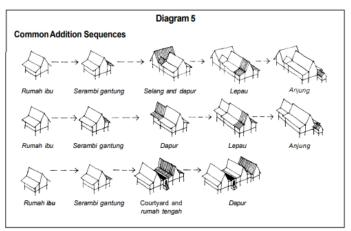


Figure 5: Common addition sequences as suggested by Yuan (1987)

From this study's analysis and Yuan's observation, it is observed that in Malay cultural architecture, the owner's status is among the determining factor on how their buildings layout will look. In short, as their status and ranking in society increases, they also change the type of house they reside in. It is also a show of power within the society. Due to this societal behavior, researchers are aware that the list of areas identified within the zones might be innumerable as they may grow through evolution. In order to establish a universal categorization system for Malay historic BIM, it is important to identify the areas that should be considered according to the zonings system discussed. From observation on the case studies conducted, the summary of the result is tabulated.

5.1 Summary of areas in the zonings

Based on the literature review and analysis carried out, a system for categorization of Malay Historic BIM library is proposed. It is found that the basic character of Malay architecture in terms of spatial composition and organization (Md. Nor and Isa, 2015) consists of private and public space, which can be further broken down as front zone, main zone, rear zone and kitchen zone (Abidin,1981) whereas the categorization for Malay building components can be categorised as 1) non-structural (architectural) 2) structural and 3) decorations (Md. Nor and Isa, 2015). In furthering the study on the zonings, the naming of areas are also identified and presented in Table 3.

Table 3: Areas according to zones

No	Front zone	Main Zone	Rear zone	Kitchen zone
1	Serambi	Rumah Ibu	Rumah Tengah	Rumah Dapur
2	Anjung	Bilik	Selang/Jambatan/Hallway	Pelantar
		Utama/Tidur/Bilik		
		Peraduan		
3	Porch	Rumah Tengah	Ruang Makan	Storage/Rumah
	** 11	D 1 1 D G 1		Padi
4	Verandah	Balai Rong Seri	Rumah Depan	Bilik Bersiram
5	Ruang	Surung	Bedroom	Bilik Persediaan
	Menghadap			
6	Ruang	Office	Servant's Room	Servant Room
	Menanti			
7	Foyer	Living Area	Balai Pacaparsada	Washing Area
8		Bilik	Balai Perasapan	Bilik Siak
		Santapan/Ruang	_	
		Santapan Diraja		
9		Balai	Kelek Anak	
10		Galeri	Yard	
11		Dewan	Bilik Mandi	
12			Serambi	
13			Ruang Rehat	

Source: Authors' work

There is an on-going debate on the use of terms for certain areas in Malay building since the analysis shows the same issue. The 'Serambi' is widely translated as 'verandah' (Zin, Ibrahim, Zain and Jamil, 2012), however according to Shireen et al. (2018), 'serambi' denotes more of an outdoor room, a completely public area where people can congregate yet they are unable to enter beyond a certain boundary in the Malay house. This is a semantic issue, where certain meaning cannot be adequately captured if they are directly translated. However, for the purpose of this paper, the authors agreed that the usage of terms is beyond the current scope and the issue needs to be properly discussed by language experts. As for now, the system proposed for MHBIM will use the current term found in case studies.

The structure of the system starts with the selection of public or private functions before moving on to the selection of zones. Inside the selected zones, there will be areas that commonly can be found within the selected zone. The areas within the zoning method can be expanded if there are more areas found to be relevant to the zones. Next, once an area is selected, the breakdown of components which can be normally found in the area is presented. From the categories, there will be various selections of BIM elements and components from the specified

area for users to choose. The system for the Malay BIM library is expected to help designers in their design and BIM practitioners with their practice. The flowchart in Figure 6 explains the process of how to use the system proposed, whereas Figure 7 shows the work breakdown system for the proposed library categorization.

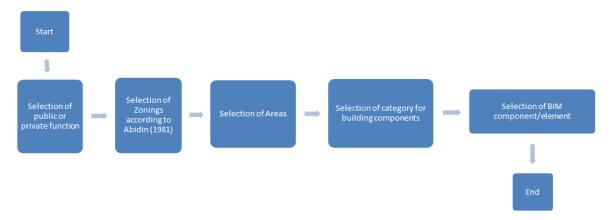


Figure 6: Process of using the proposed library

Source: Authors' work

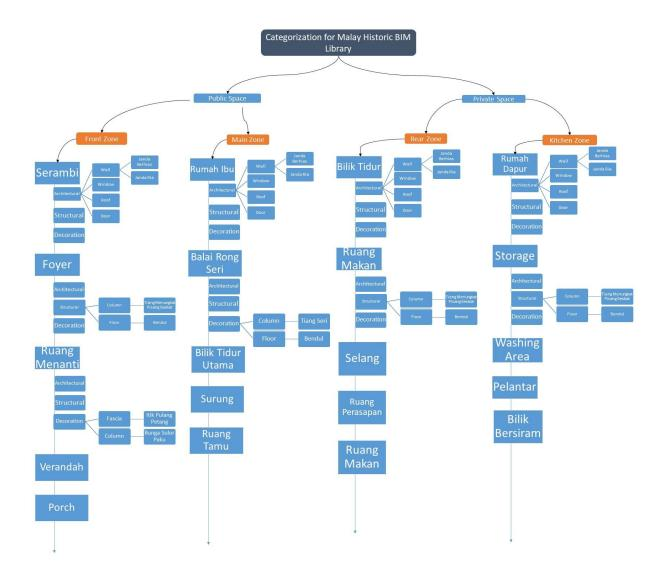


Figure 7: Breakdown of the categorization process for Malay Historic BIM library Source: Authors' work

Apart from that, since Malay buildings are rich with unique components such as 'Tiang seri' which normally located at 'Rumah Ibu' area within the Main Zone. Therefore, a coding scheme in locating the components within a Malay building is proposed to enrich the semantic of this cultural heritage BIM library. The main purpose of this enrichment is to set a guidance rule for designers so that the correct components can be placed at the correct location within a building. Hopefully, with this enrichment, 'Tiang Seri' column which normally found at 'rumah ibu' area will not be located at other areas such as the kitchen area or 'serambi'. This is important to protect the authenticity of the architectural character of the specific culture. Figure 8 shows the diagram of the proposed coding scheme.



- · Example :
- 1st tier (Zone) Main Zone (M)
- 2nd tier (Space) Rumah Ibu(RI)
- 3rd Tier (Category of component) <u>Structural (S)</u>
- 4th tier (Type of component) Column(C)
- 5th tier (Origin of component) Istana Balai Besar
- · 6th Tier (Name of component) Tiang Seri
- Hence: MRISC_Tiang Seri or Main_Rumlbu_Struc_Col_balaibesar_tiangseri

Figure 8: Proposed coding scheme to enrich the cultural heritage BIM library's semantic Source: Authors' work

6 Conclusion

Malay society is rich in values and practice moderation within their lifestyle. Their architecture symbolizes harmony in the design and their logic of space as they only expand their houses when there is a need. In embracing Industrial Revolution 4.0, the utilization of tools such as BIM is encouraged by the government of Malaysia when they mandated that starting 2020, construction projects must be BIM-operated. Therefore, it is important to create a system which is universal and expandable that reflects the character of Malay building, to ensure the continuous relevance of the proposed BIM library. By having this kind of library, it will increase the productivity of the industry and prepare the players to be more competitive in a good way. The library will provide access to industry players to consider components with Malay identity in their design. Apart from that, by utilizing BIM approach, the government's aspiration to contribute to the world's sustainable goal development also can be addressed.

7 Acknowledgements

This research was supported by a grant (TRGS16-03-003-0003) from the Ministry of Higher Education Malaysia (MOHE). This research is also supported by Kuliyyah of Architecture and Environmental Design (KAED) and Kuliyyah of Engineering of International Islamic University Malaysia.

8 References

Abidin, W.B.b.W. (1981). The Malay House: Rationale and Change (Master Thesis). M.I.T., Massachusetts. Cambridge.

Abbaszadeh, S., & Rabori, A. A. (2015). Study of Physical Elements Affecting Spatial Hierarchy in the Residential Complex, to Enhance Residents 'Satisfaction, Increase Sense of Privacy and Social Interaction, 4(1), 50–62.

Akgunduz, G., & Akkurt, H. B. (2012). The Reconstitution of Vernacular Architectural Patterns: The Interpretations of the Vernacular Housing Architecture of Bodrum. Paper presented at the 6th International Seminar on Vernacular Settlements, Famagusta, North Cyprus.

Anis, T., Raja, Q., Kadir, A., Shireen, P., Kassim, J., Syala, N. Majid, A. (2018). Identifying Malay Regional Character Through Aristocratic Architectural, (September).

Chen, Voon Fee "Architecture" The Encyclopaedia of Malaysia (Singapore: Archipelago Press, 1998)

Foster, S. M. (1989). Analysis of spatial patterns in buildings (access analysis) as an insight into social structure: Examples from the Scottish Atlantic Iron Age. *Antiquity*, *63*(238), 40–50. https://doi.org/10.1017/S0003598X00075566

Ghaffarian Hoseini, A., Berardi, U., and Dahland, N. D.. (2014). the Essence of Malay Vernacular Houses: Analysis of the Socio-Cultural, (January).

Groat, Linda & Wang, David (2013). Architectural Research Methods (2nd Edition). USA: John Wiley & Sons.

Gullberg, J. (2016). Voids and bodies: August Schmarsow, Bruno Zevi and space as a historiographical theme. *Journal of Art Historiography Number*, (14).

Hadi, Idham & Isa, Siti. (2015). PRELIMINARY STUDY OF MALAY TRADITIONAL DESIGN AUTHENTICITY IN MALAYSIAN TOURIST ACCOMMODATION FACILITIES.

Herrmann, W. Gottfried Semper: In Search of Architecture, Cambridge: The MIT Press, 1989.

Hillier, B., & Hanson, J. (1984). *The Social Logic of Space*. Cambridge: Cambridge University Press. doi:10.1017/CBO9780511597237

Hosseini, E., Mursib, G., Nafida, R., & Shahedi, B. (2016). Malay Vernacular Architecture: Mirror Of The Past, Lessons For The Future MALAY VERNACULAR ARCHITECTURE: MIRROR OF THE PAST, LESSONS FOR THE FUTURE, (November), 1–6.

John Thomas (2000): The meaning of 'style' in traditional architecture: the case of Gothic, The Journal of Architecture, 5:3, 293-306

Kamal, K. S., Ab Wahab, L., & Che Ahmad, A. (2004). Climatic design of the traditional Malay house to meet the requirements of modern living. *The Malaysian Surveyor*, (40), 43–48. Retrieved from http://buildingconservation.blogspot.my/2007/03/adaptation-design-of-traditional-malay.html

- Krygiel, E., Nies, N., and McDowell, S. 2008. Green BIM: Successful Sustainable Design with Building Information Modeling. *Wiley Publishing*, Indianapolis, USA.
- Mohd-Nor, M. F. I., & Grant, M. P. (2014). Building Information Modelling (BIM) in the Malaysian Architecture Industry, (January 2014), WSEAS_Journal_2014, page264-273.
- Mohidin, H. A. B., Ismail, A. S., & Abdullah, A. M. (2012). A STUDY OF STYLES CLASSIFICATION AND INFLUENCES ON ADMINISTRATION BUILDING IN MALAYSIA (15 th 21 st century). Seminar of International Convention: Bridging Between Old & New, 1–18.
- Montaser, A., & Moselhi, O. (2015). Methodology for Automated Generation of 4D Bim. 5th International/11th Construction Specialty Conference, 1–10.
- Nor Hayati Hussain & Veronica Ng (2011). Historical Development on Modem Architecture in Malaysia. *World Architecture*, 11/2011, 16-21.
- Park, J. (2015). "House Growing out of Site": The Case of Rudolph M. Schindler. *Jaabe*, 14(3), 513–520. https://doi.org/10.3130/jaabe.14.513
- Raktim Debnath, "Malay House, Vernacular Architecture of South-East Asia," The Issuu Publisher, accessed March 16, 2017,
- Saatci, M., & Onder, D. E. (2015). Spatial hierarchy on vernacular houses in the Eastern Black Sea Region, Turkey. *SSS 2015 10th International Space Syntax Symposium*, 1–17. Retrieved from https://www.scopus.com/inward/record.uri?eid=2-s2.0
 - Said, S. (2007). The Grammar of Traditional Malay Long-Roof Type Houses
 - Schumacher P. (2008), http://www.patrikschumacher.com/Texts/Space.htm
- Shahmie Roszalan, (2014). Case study Malay traditional house accessed from https://issuu.com/shazmie/docs/case_study_malay_traditional_house on 24th April 2017
- Shireen P. J. K., Ali M., Zainal Abidin N., Mustafa M.H., Abdullah A. (2018), Compositional-cultural evolutions as variations of Malay architectural and constructional vocabulary- a review, 18th International Conference on Language, Culture and Society 2018, ISTAC Kuala Lumpur
- Sim, S. (2010). Redefining the Vernacular in the Hybrid Architecture of Malaysia. Victoria University of Wellington
- Soltanzadeh, H. (1992), The entrance space of the old houses in Tehran, published by the Cultural Research Office in cooperation with the Municipality of Tehran, First printing
- The Races of Man in the Malay Archipelago. (2015). In Van Wyhe J. (Ed.), *The Annotated Malay Archipelago by Alfred Russel Wallace* (pp. 743-762). SINGAPORE: NUS Press. Retrieved from http://www.jstor.org/stable/j.ctv1xz0nk.50
- Wong-Wai-sung, B. A. E. D. B. A. (Hons) (Tasmania). (1995). Timber Structures in Malaysian Architecture and Buildings. *Thesis*, (March), 1–281.
 - Yaaman, N. Y., & Muhamad Azrin, R. (2013). Elemen-elemen Binaan Rumah Melayu Tradisional;

Implementasi Dalam Bentuk Kontemporari.

Yuan, L. J. (1987). The Malay House Pinang: Institute Masyarakat

Declaration of Own Work

This submission paper is my own work. Any quotation, table, photo, picture, drawing from, or description of, the work of others is acknowledged therein by reference to the sources, whether published or unpublished.



Muhammad Hadi Mustafa is currently a PhD candidate at Kuliyyah of Architecture and Environmental Design, International Islamic University Malaysia with his research interest on Building Information Modelling (BIM). He did his Master's degree in Construction Project Management from the University of Manchester, United Kingdom after completing his first degree in Bachelor of Quantity Surveying at IIUM. His research areas of interest also include the application and practicality of BIM for the heritage sector.



Dr. Maisarah Ali is a Professor in the Department of Civil Engineering in Kulliyyah of Engineering, International Islamic University Malaysia, Kuala Lumpur. Her specialist research field is in the area of Rehabilitation and Maintenance Structures, Bridge Inspection, Facilities Maintenance, Sustainable Building, Concrete, Traffic and Highway Planning, Renewal Energy, Water Environmental Planning, Occupational, Safety and Health in the construction and engineering sectors. She had involved with many international collaborative works with academics and industrialists in Malaysia and overseas in research and in the delivery of undergraduate and postgraduate courses. She is currently the Head of Department of Civil Engineering, IIUM.



Dr Kamsiah Mohd Ismail is a senior lecturer and was the Head of the Department of Civil Engineering in Kulliyyah of Engineering, International Islamic University Malaysia, Kuala Lumpur. She pursued her PhD in Engineering Education at Universiti Teknologi Malaysia. Her areas of specialization include Engineering Education, Engineering and Technology and Civil Engineering. Her research areas of interest also include in the study using technology on the structural aspects of heritage buildings.



Dr. Khairusy Syakirin Has-Yun Hashim was born in Kangar, Perlis. He pursued his Master degree in Facilities Management and Asset Maintenance at Heriot-Watt University, Scotland, and his PhD in Facilities Management at Universiti Teknologi Malaysia. Currently, he is in the Department of Quantity Surveying, Kulliyyah of Architecture and Environmental Design (KAED). Since 2013, he has been seconded to the International Institute for Halal Research and Training (INHART), IIUM, and served as the Head of Consultancy. He and his team have innovated, copyrighted and commercialized the Muslim Friendly Hotel Rating System (MFHRS), and to date has certified six hotels in Malaysia, Korea and Taiwan



Dr Mohamad Saifulnizam Suhaimi was the Head of the Department of Quantity Surveying, KAED. He graduated with PhD in Construction Management from Queensland University of Technology (QUT), his thesis focusses on Value Management (VM) in the design planning of an airport construction project. An expansion of his thesis has brought him to currently explore the relationship between VM, construction procurement and building information modelling (BIM) that influenced construction performance. An alumnus of IIUM himself, he has been teaching Value Engineering, Contract administration and building measurement ever since he joined IIUM. A nominee for IIUM Best Teacher Award for 2016. He possesses several years of experience working as Quantity Surveyor locally and internationally on civil engineering, hospital and high-rise construction projects where he specialised on Value Engineering study and cost control.